

#### LIVONIAN ORDER SIGULDA CASTLE AND SIGULDA CASTLE QUARTER

The origins of Sigulda can be found right here, in this strategically chosen and scenic location. The area includes a variety of workshops, Livonian Order Sigulda Castle, and the New Castle of Sigulda.









#### **KRIMULDA MANOR** AND WINERY "CREMON"

Krimulda manor has a certified rehabilitation facility and accommodation offers for both hotel and hostel type housing. There is an exclusive opportunity to sample wine manufactured from different berries and flowers of the local forests and gardens, revealing the secrets of calvados and winemaking.






#### TURAIDA MUSEUM RESERVE

The most visited museum in Latvia, the Turaida Historical Centre has evolved over a thousand years; in the 43 ha large territory you can find architectural, artistic, and historical monuments. The museum offers to visit the castle complex, the church, the walls of the ruins, the hill of Folksongs ("Dainu kalns"). You will see the marvellous landscape from the viewing tower, as well as other historical buildings.





#### CREATIVE WORKSHOPS OF SIGULDA



#### SIGULDA CASTLE QUARTER

In the Sigulda Castle Ouarter, visitors are welcomed to buy handcrafts and participate in creative workshops: ceramics, textiles, wood, leather jewellery, paper art and, of course, the Sigulda walking-stick workshop. Everyone will find a souvenir to take home from an exciting holiday.

Here you can organise an unforgettable party photoshoot, taste ice cream and other snacks made in Sigulda, as well as, after a long day, enjoy dinner in the Castle Café. In the summer season musical events are guaranteed on the weekends.



Address: Sigulda, Pils iela 16 Coordinates: 57.165573 24.850205 More information: http://tourism.sigulda.lv/sigulda-castle-quarter-en/



The Live Silver Museum, as a new offer (the newest member), opened in the Sigulda Castle Quarter. The exposition was created by the jeweller, artist and philosopher Olegs Auzers. Visitors have the opportunity to learn the story of the origin of each artwork and get to know the various characteristics of silver, take a quided tour, as well as taste silver water.

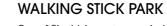




Address: Sigulda, Pils iela 16/18 Coordinates: 57.166409 24.849655

Address: Sigulda, Mednieku iela 3 Coordinates: 57.167765 24.829883 Coordinates: 57.186824 24.847800

NATURE AND CITY LIFE



One of Sigulda's most recognisable symbols is the famous walking stick. The presence of it can already be found in brochures issued in the 19th century, which stated that "a walking stick that can be bought from a boy, will be useful for walking along Sigulda's ravines". Therefore, this park serves as a reminder of this legend. To this day, walking sticks are still the most popular souvenir in Sigulda.


Address: Sigulda, at the crossroads of Cesu and Poruka iela Coordinates: 57.161768 24.849483



#### FESTIVITY SQUARE

There are a few who are able to stay indifferent and hold their breath while the sun sets and the fog swells over the ancient valley, when standing at edge of the Festivity Square. This view not only delights the guests of the city, but also the locals of Sigulda, who gather here to remind themselves from time to time that they live in Latvia's most beloved and beautiful city. This is also a very popular place to take photos!

Address: Sigulda, Leona Paegles iela 22 Coordinates: 57.161254 24.843828



#### **RAVINE RAGANU KATLS**

Raganu katls ("A Witch Pot") is an impressive ravine located in the area of the Dauda River. It's 30 m high, 20 m wide. The mention of this ravine is bound to something a little frightening and mythic. It tells a story that during ancient times witches were caught there and started running off the precipice at such a speed as to break a big hole that resembled a pot.

#### Coordinates: 57.175954, 24.886079



#### PARADISE HILL - PAINTERS' HILL

The breath-taking scenery of Paradise Hill, which looks out from the cliff to the Gauia valley has been painted by several prominent artists, hence the name of the place - Painter's hill. From the top of the mountain, several paths allow one to walk through the tree-lined viewing area.

Address: Situated between Vejupite (Vejupite) ravine and the River Gauja primeval valley Coordinates: 57.174864 24.865852



#### EMPEROR'S VIEW

The viewing place/site in the ancient Gauja valley on the high Beites cliff was specially made in honour of the visit of Tsar Alexander II to Sigulda in the second half of the 19th century.

A viewpoint with a picturesque landscape that is part of a network of trails on the bank of the Gauja from where one can continue their hike.

#### Coordinates: 57.143704 24.819398



## GUTMAN'S CAVE

Largest cave in the Baltics – grotto. It is considered to be the oldest tourist attraction in Latvia. Gutman's cave is recognised as an ancient place of worship, as well as the richest sight filled with legends and tales. Inscriptions are engraved, dating back to the 17th century. The Rose of Turaida, as well as other legends, started right here.

Address: Sigulda, Turaidas iela 2A Coordinates: 57.176106 24.842628

# ROUTE PLANNING. TOURISM INFORMATION. TOURS AND RESERVATIONS

i

S

Sigulda County Tourism Information Centre


Sigulda, Ausekla jela 6. +371 67971335, info@sigulda.lv,

Sigulda County Tourism Information Centre "Gūtmanala"

Turaidas iela 2A, Sigulda, +371 61303030. info@sigulda.lv,

More information about tourism offers are available on the Sigulda mobile





PIKENE CLIFF Coordinates: 57.150641 24.824129



#### DEVIL'S ROCK AND CAVE

The Devil's rock outcrops are 250 m long and about 15 m high. 8 m above the water an ancient cult site, Devil's cave, has formed. A protected geological object, which is best viewed from the opposite bank of the River Gauja, along which there are various walking trails as well.

Address: Sigulda, on the right bank of the River Gauja, approximately 3 km below the Gauja bridge Coordinates: 57.149674 24.811865



#### SIGULDA SPORTS CENTRE

Multifunctional sports centre with two swimming pools, a water park, a weightlifting hall, group exercise halls, a 100 m running track and a gym.





Address: Sigulda, Kronvalda iela 7A Coordinates: 57.159457 24.859566



## **BOBSLEIGH AND** LUGE TRACK "SIGULDA"

The only track in the Baltics, the adrenaline, and its powerful speed can be enjoyed not just by professional athletes, as the bobsleigh rides are available for everyone. 1420 m length, 16 turns, and 200 m long braking distance.

Rides are available with vučko in the winter, and summer-bob in the summer.



Address: Sigulda, Šveices iela 13 Coordinates: 57.150837 24.840892



#### ADVENTURE PARK "MEŽAKAKIS"

An obstacle course situated in a forest with the opportunity to walk on ropes, nets, bridges, swings, stairs, and go like the wind. Six difficulty levels are available.



Address: Sigulda, Senču iela 1

Coordinates: 57.143178 24.829157



# LASERTAG "POLIGON-1"

Adrenaline rush and challenging exercise. A game that thrills and unites everyone as a team. A laser battle that will only be accomplished with the help of teamwork. Action-Quest and Maze Minotaur are also available.



Address: Sigulda, Miera iela 15 Coordinates: 57.170000 24.860278



# ACTIVITIES



The largest outdoor adventure park in the Baltics a 400 m long toboggan track, a chairlift with a great view over the Gauja valley, obstacle course in the trees, trampoline park, giant swing, catapult and other attractions. The park is suitable for both families with children and adrenaline seekers.





Address: Sigulda, Peldu iela 1 Coordinates: 57.159627 24.838678



# SIGULDA FOOTBALL GOLF PARK

The first 18-hole football golf park in the Baltics, located in the picturesque Gauja National Park, where you can turn a walk into an exciting adventure! From the starting area, you have to kick the ball in a hole, using the least amount of kicks. The game is suitable for both families with children and large groups of different ages.

#### Address: Krimuldas novads, "Kraujiņas" Coordinates: 57.1927 24.8720



#### CABLE CAR OVER THE RIVER GAUJA

The oldest cable car in the Baltics with a cable length of 1020 m and 43 m above the river. Thrill-seekers are invited to try the bungee jumping or zip-line attraction "ZERGLIS". Smart Bike rides are available as well as SUP board rental.

Address: Sigulda, J. Poruka iela 14 Coordinates: 57.1645 24.8458



## "AERODIUM"

The first vertical wind tunnel in Eastern Europe. By changing your body position, the laws of aerodynamics will allow you to take off into the sky, perform a variety of movements, and feel incredible emotions.



Address: Sigulda, Riga – Vidzeme ceļš (A2), 47th km Coordinates: 57.133349 24.786141

